Air Quality Update - 2017



UK Government Air Quality Plan

- Released in July, the plan focuses on reducing Nitrogen Dioxide (NO₂),
- 29 named Local Authorities required to produce action plans,
- Based on Pollution Climate Mapping, which did not take into account local monitoring,
- ▶ Government plans to produce a Clean Air Strategy in 2018, which will address other pollutants including Particulate Matter,
- ▶ A Clean Air Fund will also be established.



Integrating our AQ Action Plan with our Local Plan

- We are taking this opportunity to update our Air Quality Action Plan (AQAP),
- Great opportunity to work closely with our Planners,
- Looking at the combined impact of developments in the Local Plan on AQ,
- Opportunity to adopt Kent and Medway Air Quality Partnerships planning guidance.



K&MAQP Planning Guidance

- Seeks to standardise the approach to assessing planning applications,
- Identify applications that need Air Quality / Emissions Mitigation assessments,
- Set an expectation for developers surrounding mitigation measures, as well as contributions to other local initiatives.



Modelling AQ for the Borough

- Pressure to increase residential development,
- Commissioning an external consultancy to model AQ for the Borough,
- Holistic approach will allow us to spot new areas of AQ concern,
- Request appropriate mitigation from developers, and comment on future planning applications more effectively.



Air Quality Action Plan

- Look into opportunities to deliver real change
 - Bus retrofitting,
 - Provision of cycle routes,
 - Provision of electric vehicle charging points, outside of the domestic setting,
- Working closely with schools and businesses, to raise awareness of AQ issues,
- Focus on borough-wide mitigation including an EV charging infrastructure and active transport,
- Opportunity to work with external partners such as KCC Highways.



Monitoring AQ within TMBC

- ► The importance of Air Quality and its impact on public health is now widely recognised,
- Currently 7 Air Quality Management Areas (AQMAs) have been gedeclared across the District,
- Monitoring NO₂ at 52 sites, with 74 diffusion tubes and a continuous analyser,
- ► No exceedances of NO₂ limits levels outside of those areas already declared as AQMA's.



Air Quality Management Areas (AQMAs)

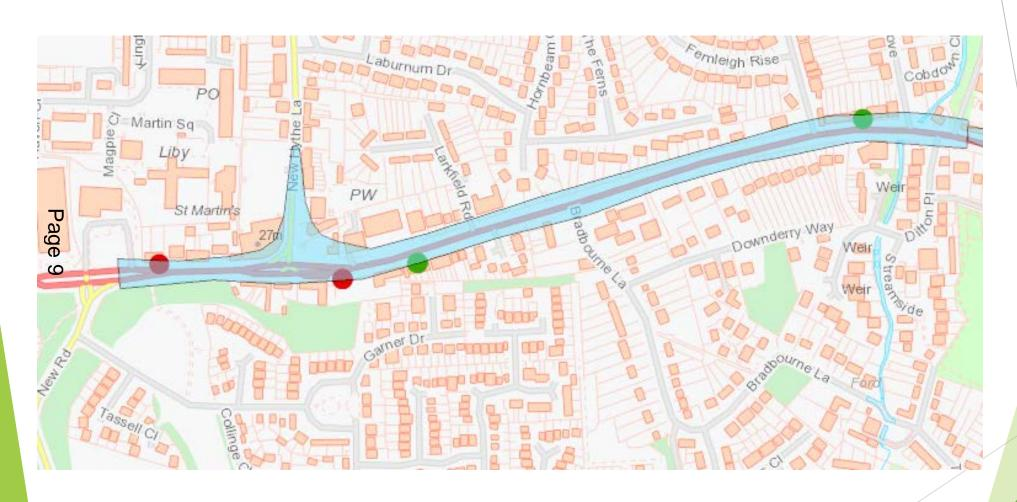
- 1. Larkfield
- 2. Borough Green

3. Wateringbury

- 4. Tonbridge High Street
- 5. Ditton
- 6. Aylesford
- 7. M20

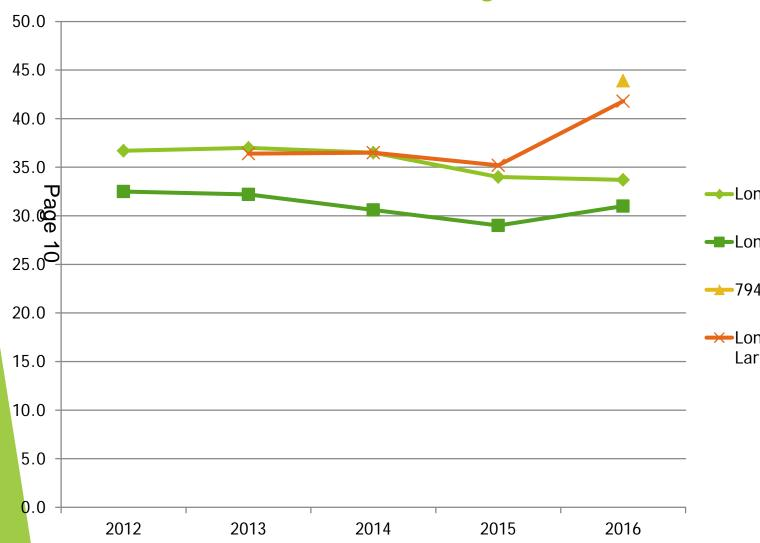


Larkfield AQMA





Larkfield Air Quality



→ London Road, Larkfield (no 743)

---London Road, Larkfield (no 606)

→ 794 London Rd, Larkfield

London Road (by Wealden Hall), Larkfield Bus stop (W bound)

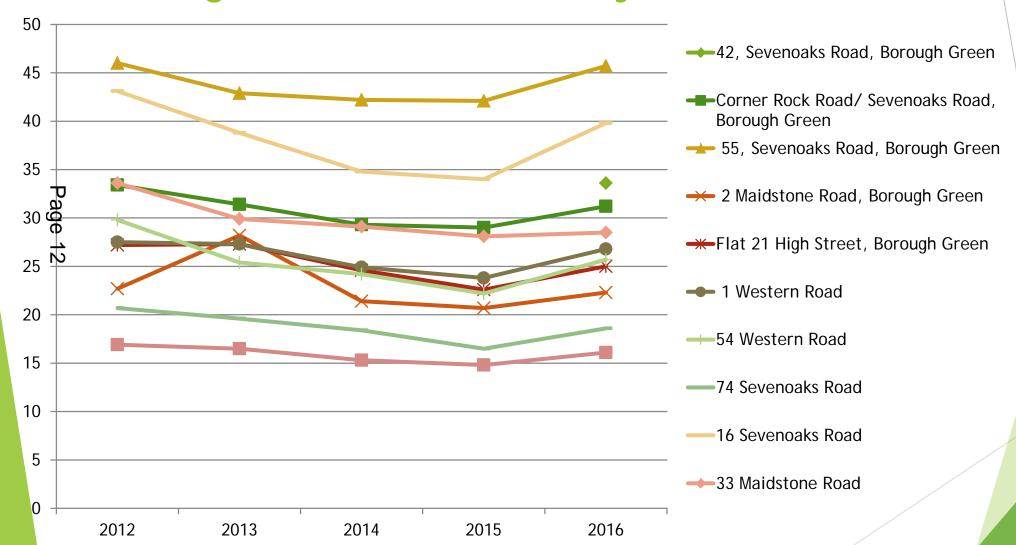


Borough Green AQMA





Borough Green Air Quality





Further information & Contact

- https://www.tmbc.gov.uk/services/environment-andplanning/pollution/airquality
- http://www.kentair.org.uk
- Christopher.Luche@tmbc.gov.uk / Crispin.Kennard@tmbc.gov.uk



This page is intentionally left blank